


Draft Tier 1 Environmental Impact Statement and Preliminary Section 4(f) Evaluation

Appendix B, References

March 2019



Federal Aid No. 999-M(161)S ADOT Project No. 999 SW 0 M5180 01P





1

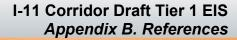
5

Executive Summary

- 2 Federal Highway Administration (FHWA). 2012. Section 4(f) Policy Paper. Office of Planning, 3 Environment, and Realty Project Development and Environmental Review, Washington,
- 4 D.C.


Chapter 1, Purpose and Need

- 6 Arizona Commerce Authority. 2014. State of Arizona Opens Trade and Investment Office in 7 Mexico. Internet website: https://www.azcommerce.com/news-events/news/state-of-8 arizona-opens-trade-and-investment-office-in-mexico/. Accessed January 10, 2018.
- 9 Arizona-Mexico Commission. 2017. Why Mexico Matters. Internet website: 10 http://www.azmc.org/why-mexico-matters/. Accessed January 10, 2017.
- 11 Arizona Department of Transportation (ADOT). 2017a. Purpose and Need Memorandum. 12 February 2017. Available at http://www.i11study.com/Arizona/PDF/I-11-Purpose-and-13 Need-Memorandum-022417.pdf.
- 14 Arizona Department of Transportation (ADOT). 2017b. Arizona Statewide Travel Demand Model 15 (Arizona Model). 2040 model runs completed in August 2017.
- Arizona Department of Transportation (ADOT). 2017c. Arizona State Freight Plan. 16
- 17 Arizona Department of Transportation (ADOT). 2016a. What Moves You Arizona: 18 Transportation in Arizona.
- 19 Arizona Department of Transportation (ADOT). 2016b. 2017-2021 Current Five-Year Transportation Facilities Construction Program. 20
- 21 Arizona Department of Transportation (ADOT). 2014. Arizona's Key Commerce Corridors.
- 22 Federal Highway Administration (FHWA). 2016. Fixing America's Surface Transportation Act or 23 "FAST Act": A Summary of Highway Provisions. Internet website: 24 https://www.fhwa.dot.gov/fastact/summarv.cfm. Accessed March 26. 2018.
- 25 Federal Highway Administration (FHWA). 2015. Congressional High Priority Corridors.
- 26 Federal Highway Administration (FHWA). 2004. Chapter 18: Strategic Highway Network (STAHNET). In 2014 Status of the Nation's Highways, Bridges, and Transit: Conditions 27 28 & Performance. Federal Highway Administration and Federal Transit Administration.
- 29 U.S. Department of Transportation, Washington D.C. Available at
- https://www.fhwa.dot.gov/policy/2004cpr/chap18.cfm. Accessed February 1, 2018. 30
- 31 Google Maps. 2015.
- 32 Maricopa Association of Governments (MAG). 2013. Freight Transportation Framework Study. 33 Available at http://www.bqaz.org/freightStudy.asp?mS=m17. Accessed April 16, 2018.
- 34 Nelson, A. C. and R. E. Lang, 2011, Megapolitan America: A New Vision for Understanding America's Metropolitan Geography. American Planning Association. 35





| 1 2 | Nevada Department of Transportation (NDOT). 2018. <i>I-11 Project Fact Sheet</i> . Available at https://www.nevadadot.com/Home/ShowDocument?id=13986. |
|----------------------|---|
| 3 4 5 | Nevada Department of Transportation (NDOT). 2017. Interstate 11. Internet website: https://www.nevadadot.com/projects-programs/road-projects/interstate-11. Accessed March 26, 2018. |
| 6 7 | Nevada Department of Transportation (NDOT) and Arizona Department of Transportation (ADOT). 2014a. <i>I-11 and Intermountain West Corridor Study: Purpose and Need</i> . |
| 8 9 | Nevada Department of Transportation (NDOT) and Arizona Department of Transportation (ADOT). 2014b. <i>I-11 and Intermountain West Corridor Study: Business Case</i> . |
| 10 11 12 | Nevada Department of Transportation (NDOT) and Arizona Department of Transportation (ADOT). 2013. <i>I-11 and Intermountain West Corridor Study</i> , Corridor Justification Report. |
| 13 14 | Transportation Research Board. 2010. Chapter 12/Basic Freeway and Multilane Highway Segments. In <i>Highway Capacity Manual Version 6.0</i> . Washington, D.C. |
| 15 16 | University of Arizona. 2017. <i>Arizona Trade Overview</i> . Available at https://azmex.eller.arizona.edu/arizona-trade-overview. Accessed January 10, 2018. |
| 17 | Chapter 2, Alternatives Considered |
| 18 19 | Arizona Department of Transportation (ADOT). 2018. Travel Forecasting Methods and Analysis Report. |
| 20 21 22 | Arizona Department of Transportation (ADOT). 2017a. <i>I-11 Tier 1 EIS Purpose and Need Memorandum – Final.</i> February 2017. Available at http://i11study.com/Arizona/Documents.asp. Accessed February 9, 2018. |
| 23 | Arizona Department of Transportation (ADOT). 2017b. Arizona State Freight Plan. |
| 24 25 26 | Arizona Department of Transportation (ADOT). 2017c. <i>I-11 Tier 1 EIS Scoping Summary Report</i> . January 2017. Available at http://i11study.com/Arizona/Documents.asp. Accessed February 9, 2018. |
| 27 28 29 30 | Arizona Department of Transportation (ADOT). 2016. Arizona Passenger Rail Corridor Study, Tucson to Phoenix: Final Tier 1 Environmental Impact Statement. December 2016. Available at https://www.azdot.gov/planning/transportation-studies/PassengerRail/finaltier-1-eis-and-rod. Accessed March 30, 2018. |
| 31 32 33 34 | Arizona Department of Transportation (ADOT). 2014. <i>Arizona's Key Commerce Corridors: Local Jos, Global Markets.</i> March 2014. Available at https://www.azdot.gov/planning/transportation-programs/key-commerce-corridors. Accessed February 7, 2018. |
| 35 36 37 | Federal Railroad Administration (FRA). 2014. Southwest Multi-State Rail Planning Study, Summary Report. September 2014. Available at https://www.fra.dot.gov/eLib/Details/L16012. Accessed March 30, 2018. |





| 1 2 3 4 | Khairalla, Rofida. 2018. Semi-truck plant announced in Coolidge, would employ up to 2,000. Coolidge Examiner, August 28. Available at https://www.pinalcentral.com/coolidge_examiner/news/semi-truck-plant-announced-in-coolidge-would-employ-up-to/article_ecc7ccbd-5d23-5103-ae76-b69205f39557.html. |
|----------------------|--|
| 5 6 7 | Maricopa Association of Governments (MAG). 2013a. Freight Transportation Framework. Available at http://www.bqaz.org/freightStudy.asp?mS=m17. Accessed February 8, 2018. |
| 8 9 10 11 | Maricopa Association of Governments (MAG). 2013b. <i>Hassayampa Valley Rail Corridors Cost Analysis Update</i> . October 2013. Available at http://www.bqaz.org/pdf/freight/BQAZ-FRGHT_2013-11-05_Hassayampa-Valley-Rail-Corridors-Cost-Analysis-Update.pdf. Accessed March 30, 2018. |
| 12 13 14 | Maricopa Association of Governments (MAG). 2009. I-8/I-10 Hidden Valley Transportation Framework Study. February 2009. Available at http://www.bqaz.org/hiddConcept.asp. Accessed February 7, 2018. |
| 15 16 | Maricopa Association of Governments (MAG). 2007. I-10/Hassayampa Valley Study. Available At http://www.bqaz.org/hasReports.asp?mS=m3. |
| 17 18 | Nevada Department of Transportation (NDOT) and Arizona Department of Transportation (ADOT). 2014. <i>I-11 and Intermountain West Corridor Study</i> , Corridor Concept Report. |
| 19 20 21 22 | Nevada Department of Transportation (NDOT) and Arizona Department of Transportation (ADOT). 2013. <i>I-11 and Intermountain West Corridor Study: Utility and Energy Focus Group</i> . Available at http://i11study.com/IWC-Study/PDF/2013/2013-01-08-I-11-UtilityEnergy-Focus-Group-Report-FINAL.pdf. Accessed March 30, 2018. |
| 23 24 25 | Office of the Governor Doug Ducey. 2018. Self-Driving Truck Company TuSimple Announces Expansion in Tucson, Arizona. Available at https://azgovernor.gov/governor/news/2018/09/self-driving-truck-company-tusimple-announces-expansion-tucson-arizona. |
| 26 | Phoenix Business Journal, January 30, 2018, January 31, 2018 and February 2018. |
| 27 28 29 30 | Pima Association of Governments (PAG). 2014. Regionally Significant Corridors Study Final Report. January 2014. Available at https://www.pagnet.org/Programs/TransportationPlanning/RegionallySignificantCorridors Study/tabid/1142/Default.aspx. Accessed February 7, 2018. |
| 31 32 33 34 | Pinal County. 2008. <i>Regionally Significant Routes for Safety and Mobility</i> . December 2008. Available online http://www.pinalcountyaz.gov/publicworks/transportationplanning/pages/longrangetransportation.aspx. Accessed February 7, 2018. |
| 35 36 | Pinal Regional Transportation Authority (RTA). 2017. <i>Pinal Regional Transportation Plan</i> . Board Approved June 2017. Available at http://pinalrta.org/. Accessed February 7, 2018. |



1 Chapter 3, Affected Environment and Environmental Consequences

| 2 | Section | 3.3, | Land | Use | and | Section | 6(| f) |
|---|---------|------|------|-----|-----|---------|----|----|
| | | | | | | | | |

- Arizona State Legislature. Title 9 Cities and Towns, General Plans; Authority; Scope. ARS §9-4 461.05.
- 5 Arizona State Legislature. Title 11 Counties, Comprehensive Plan; Contents. ARS §11-804.
- US Department of the Interior, National Park Service, no date. Land and Water Conservation
 Fund Act Grant List (Internet website: http://waso-lwcf.ncrc.nps.gov/public/index.cfm)
 accessed June 9, 2017.

Section 3.5, Community Resources and Environmental Justice

- 10 Downtown Tucson Partnership. 2017. *Neighborhoods*. (Internet website:
- 11 https://www.downtowntucson.org/live-work/neighborhoods/) accessed December 18,
- 12 2017.

9

- 13 FHWA. 2012. FHWA Order 6640.23A: FHWA Actions to Address Environmental Justice in
- 14 Minority Populations and Low-Income Populations. Available at
- https://www.fhwa.dot.gov/legsregs/directives/orders/664023a.cfm. Last accessed
- 16 December 26, 2018.
- 17 Federal Highway Administration. 2015. FHWA Environmental Justice Reference Guide.
- 18 Available at
- 19 https://www.fhwa.dot.gov/environment/environmental_justice/publications/reference_gui
- de 2015/fhwahep15035..pdf. Last accessed December 26, 2018.
- 21 Federal Register Volume 59, Number 32. 1994. Executive Order 12898. Available at
- 22 https://www.archives.gov/files/federal-register/executive-orders/pdf/12898.pdf. Last
- 23 accessed December 26, 2018.
- 24 Federal Register Volume 65, Number 159. 2000. Executive Order 13166. Available at
- 25 https://www.govinfo.gov/content/pkg/FR-2000-08-16/pdf/00-20938.pdf. Last accessed
- 26 December 26, 2018.
- 27 United State Census Bureau. 2017. Geographic Terms and Concepts Place. Available at
- 28 https://www.census.gov/geo/reference/gtc/gtc_place.html. Last accessed December 18,
- 29 2017.
- 30 United States Census Bureau. American Community Survey 5-year Estimates. 2015a. *B17004*:
- 31 Poverty Status in the Past 12 Months of Individuals By Sex By Work Experience.
- 32 Accessed October 24, 2017.
- 33 United States Census Bureau. American Community Survey 5-year Estimates. 2015b. *B16001*:
- 34 Limited English Speaking Households. Accessed August 8, 2017 and December 1,
- 35 2017.
- 36 United States Census Bureau. Decennial Census. 2010. *DP-1: Profile of General Population*
- 37 and Housing Characteristics. Accessed October 24, 2017.





| 1 2 3 4 | United States Department of Transportation (USDOT). 2012. Final DOT Environmental Justice Order 5610.2(a). Available at https://www.fhwa.dot.gov/environment/environmental_justice/ej_at_dot/orders/order_5602a/dot56102a.pdf. Last accessed December 26, 2018. |
|----------------------|--|
| 5 6 7 | USDOT. 2016. Environmental Justice Strategy. Available at https://www.transportation.gov/policy/transportation-policy/environmental-justice-strategy. Last accessed December 26, 2018. |
| 8 9 | USDOT. 2018. Community Impact Assessment: A Quick Reference Guide for Transportation. Available at https://www.fhwa.dot.gov/livability/cia/. Last accessed Oct 11, 2018. |
| 10 | Section 3.6, Economic Impacts |
| 11 12 | Arizona Commerce Authority (ACA). 2017. Five Year Plan, Leveraging Next-Gen Trends to Grow Arizona's Economy (2018-2022). Phoenix, Arizona. |
| 13 14 | Arizona Game and Fish Department. 2018. <i>Draft Wildlife and Habitat Resources within the I-11 Study Area</i> . |
| 15 16 17 | Arizona-Mexico Commission, Arizona Commerce Authority, Arizona Department of Transportation (ADOT), Arizona Office of Tourism. 2013. <i>Arizona Border Communities Roadmap</i> . Available at http://www.azttca.org/PDF/Border-Communities-Roadmap.pdf. |
| 18 19 | Dean Runyan Associates. 2017. Arizona Travel Impacts 1998-2016. Prepared for the Arizona Office of Tourism. June 2017. |
| 20 21 22 23 | Khairalla, Rofida. 2018. Semi-truck plant announced in Coolidge, would employ up to 2,000. Coolidge Examiner, August 28. Available at https://www.pinalcentral.com/coolidge_examiner/news/semi-truck-plant-announced-in-coolidge-would-employ-up-to/article_ecc7ccbd-5d23-5103-ae76-b69205f39557.html. |
| 24 25 | Regional Economic Models, Inc. (REMI).2017. TranSight Model for Arizona Department of Transportation. Data obtained November 2017. |
| 26 27 28 | Southwick Associates, Inc. 2013. <i>Tucson Audubon Society: The Economic Contributions of Wildlife Viewing to the Arizona Economy: A County Level Analysis</i> . Tucson Audubon Society and Arizona Game and Fish Department. |
| 29 30 31 32 | Thomas, C. C., L. Koontz, and E. Cornachione. 2018. 2017 National Park Visitor Spending Effects: Economic Contributions to Local Communities, States, and the Nation. Natural Resource Report NPS/NRSS/EQD/NRR—2018/1616. National Park Service, U.S. Department of the Interior. April 2018 |
| 33 34 35 | United States Fish and Wildlife Service (USFWS). 2011. <i>National Survey of Fishing, Hunting, and Wildlife-Associated Recreation</i> . US Department of the Interior, US Fish and Wildlife Service, and US Department of Commerce, US Census Bureau. |
| 36 | Section 3.7, Archaeological, Historical, Architectural, Cultural Resources |
| 37 38 | Council on Environmental Quality and Advisory Council on Historic Preservation. 2013. NEPA and NHPA, a Handbook for Integrating NEPA and Section 106. Washington, D.C. |



| 1 2 3 4 | Mitchell, D. R., A. Gregory, T. Jones, K. L. David, and Z. Rothwell. 2018. Class I Overview for Tier 1 Planning of Intestate 11, Nogales to Wickenburg, Arizona: Archaeological Sites and Historical Structures. Project 15-057:CSUR. Archaeological Consulting Services, Tempe, Arizona. |
|----------------------|---|
| 5 6 7 | Ryden, D. W., J. E. Ryden, and J. Jachowski. 2018. <i>Class I Overview for Tier 1 Planning of Intestate 11, Nogales to Wickenburg, Arizona: Historic Districts and Buildings</i> . Report 1611.1b. Ryden Architects, Phoenix, Arizona. |
| 8 | Section 3.8, Noise |
| 9 10 | Arizona Department of Transportation (ADOT). 2017. Noise Abatement Requirements. ADOT NAR Rev May 2017. |
| 11 12 | Arizona Department of Transportation (ADOT). 2016. Final Noise Report: State Route 189, International Border to Grand Avenue. |
| 13 14 | Arizona Department of Transportation. 2015. Interstate 19, San Xavier Road to Interstate 10 (MP 56.3 – MP 63.0). |
| 15 16 | Arizona Department of Transportation (ADOT). 2014. Final Noise Report: Ajo Way (SR 86) Traffic Interchange. |
| 17 18 | Arizona Department of Transportation (ADOT). 2013. Interstate 10 Corridor Study – Tangerine Road to Ina Road. |
| 19 20 | Federal Highway Administration (FHWA). 2011. Highway Traffic Noise: Analysis and Abatement Guidance. |
| 21 22 | Federal Highway Administration (FHWA). 1996. <i>Measurement of Highway-Related Noise</i> . FHWA-PD-96-046/DOT-VNTSC-FHWA-96-5. May. |
| 23 24 | Job, J.R. 2016. Saguaro National Park: Acoustic Monitoring Report. Natural Resource Report NPS/NRSS/NSNSD/NRR—2016/1347. National Park Service, Fort Collins, Colorado. |
| 25 | Section 3.9, Visual and Aesthetics |
| 26 27 | Brown, D. E. 1994. <i>Biotic Communities Southwestern United States and Northwestern Mexico.</i> University of Utah Press, Salt Lake City. |
| 28 29 | Bureau of Land Management (BLM). 1984. <i>Manual 8400 – Visual Resource Management</i> . Department of the Interior, BLM, Washington, D.C. |
| 30 31 | Bureau of Land Management (BLM). 1986, <i>Manual H-8410-1 – Visual Resource Inventory</i> . Department of the Interior, BLM, Washington, D.C. |
| 32 33 | Federal Highway Administration (FHWA). 1987. <i>Technical Advisory (T6640.8A)</i> . https://www.environment.fhwa.dot.gov/projdev/impTA6640.asp. |
| 34 35 36 37 | Federal Highway Administration (FHWA). 2015. <i>Guidelines for the Visual Impact Assessment of Highway Projects</i> . Washington, D.C. www.environment.fhwa.dot.gov/guidebook/documents/VIA_Guidelines_for_Highway_Projects.asp. |



| 1 2 | Fenneman, N. 1931. <i>Physiography of Western United States</i> . McGraw-Hill Book Company. New York and London. 1931. |
|----------------------|---|
| 3 | International Dark-Sky Association 2017. Internet website: http://www.darksky.org/idsp/ |
| 4 | Section 3.10, Air Quality |
| 5 6 7 | Arizona Department of Environmental Quality (ADEQ). 2011. <i>Arizona State Implementation Plan: Regional Haze Under Section 308 Of the Federal Regional Haze Rule</i> . Air Quality Division, ADEQ, Phoenix, Arizona. |
| 8 9 10 11 | Federal Highway Administration (FHWA). 2016. Updated Interim Guidance on Mobile Source Air Toxics Analysis in NEPA Documents. Internet Website: https://www.fhwa.dot.gov/environMent/air_quality/air_toxics/policy_and_guidance/msat//Accessed July 16, 2017. |
| 12 13 14 | Federal Motor Carrier Safety Administration. 2018. Commercial Zones United States/Mexico Ports of Entry. Available at https://ai.fmcsa.dot.gov/SafetyProgram/ rptComeZone.aspx. Accessed September 14, 2018. |
| 15 16 17 18 | International Panel on Climate Control (IPCC). 2014. Climate Change 2014: Synthesis Report for Policymakers. Contribution of Working Groups I, II, and III to the Fifth Assessment Report of the Intergovernmental Panel on Climate Change [Core Writing Team, R.K. Pachauri and L.A. Meyer (eds.)]. IPCC, Geneva, Switzerland. |
| 19 20 21 | The White House. 2014. <i>U.SChina Announcement on Climate Change</i> . Office of the Press Secretary. Available at https://obamawhitehouse.archives.gov/the-press-office/2014/11/11/us-china-joint-announcement-climate-change. Accessed June 5, 2015. |
| 22 23 24 | United States Environmental Protection Agency (USEPA). 2017a. Reviewing National Ambient Air Quality Standards (NAAQS): Scientific and Technical Information. Internet Website: https://www.epa.gov/naaqs. Accessed July 16, 2017. |
| 25 26 27 | United States Environmental Protection Agency (USEPA). 2017b. Mobile Source Pollution and Related Health Effects. Internet Website: https://www.epa.gov/mobile-source-pollution). Accessed July 16, 2017. |
| 28 29 | United States Environmental Protection Agency (USEPA). 2017c. Integrated Risk Information System. Internet Website: https://www.epa.gov/iris. Accessed July 16, 2017. |
| 30 31 32 | United States Environmental Protection Agency (USEPA). 2011. National Ambient Air Toxics Assessment. Internet Website: https://www.epa.gov/national-air-toxics-assessment/2011-nata-assessment-results. Accessed July 16, 2017. |
| 33 34 35 | United States Environmental Protection Agency (USEPA). 2007. Control of Hazardous Air Pollutants from Mobile Sources; Final Rule. EPA-HQ-OAR-2005-0036, Washington, D.C. |
| 36 | Section 3.11, Hazardous Materials |
| 37 | Arizona Revised Statute. 2017. Title 49 – The Environment. |

38

Arizona Administrative Code. 2017. Title 18 – Environmental Quality.



- 1 GeoSearch. 2017. E RecSearch Report, Target Property: I-11 Segment A.
- 2 GeoSearch. 2017. E RecSearch Report, Target Property: I-11 Segment B.
- 3 GeoSearch. 2017. E RecSearch Report, Target Property: I-11 Segment C.
- 4 GeoSearch. 2017. E RecSearch Report, Target Property: I-11 Segment D.
- 5 GeoSearch. 2017. E RecSearch Report, Target Property: I-11 Segment E.
- 6 GeoSearch. 2017. E RecSearch Report, Target Property: I-11 Segment F.
- 7 GeoSearch. 2017. E RecSearch Report, Target Property: I-11 Segment G.
- 8 GeoSearch. 2017. E RecSearch Report, Target Property: I-11 Segment L, I2 & I1.
- 9 GeoSearch. 2017. E RecSearch Report, Target Property: I-11 Segment M.
- 10 GeoSearch. 2017. E RecSearch Report, Target Property: I-11 Segment N.
- 11 GeoSearch. 2017. E RecSearch Report, Target Property: I-11 Segment Q1, K & H.
- 12 GeoSearch. 2017. E RecSearch Report, Target Property: I-11 Segment Q2.
- 13 GeoSearch. 2017. E RecSearch Report, Target Property: I-11 Segment Q3.
- 14 GeoSearch. 2017. E RecSearch Report, Target Property: I-11 Segment R.
- 15 GeoSearch. 2017. E RecSearch Report, Target Property: I-11 Segment S.
- 16 GeoSearch. 2017. E RecSearch Report, Target Property: I-11 Segment U.
- 17 GeoSearch. 2017. E RecSearch Report, Target Property: I-11 Segment X.
- 18 Section 3.12, Geology, Soils, and Prime and Unique Farmlands
- Arizona Department of Water Resources (ADWR). 2017. GIS Data, Land Subsidence. Internet
- 20 website: http://gisdata-
- 21 azwater.opendata.arcgis.com/datasets/f4a472dbe8da45c39dddc83d6ae84dd2 0.
- 22 Accessed June 15, 2017.
- 23 Arizona Geological Survey (AZGS). 2017a. Locations of Mapped Earth Fissure Traces in
- 24 Arizona v. 01.31.2016. AZGS Document Repository. Internet website:
- 25 http://repository.azgs.az.gov/uri_gin/azgs/dlio/997. Accessed July 18, 2017.
- 26 Arizona Geological Survey (AZGS). 2017b. Estimated Depth to Bedrock in Arizona, v 1.0. AZGS
- 27 Document Repository. Internet website:
- 28 http://repository.azgs.az.gov/uri_gin/azgs/dlio/584. Accessed June 15, 2017.
- 29 Arizona Geological Survey (AZGS). 2007. Land Subsidence and Earth Fissures in Arizona,
- 30 Research and Informational Needs for Effective Risk Management. Contributed Report
- 31 CR-07-C. Tucson, Arizona.



| 1 2 | Arizona Geological Survey (AZGS). 2000. Geologic Map of Arizona. Internet website: http://www.azgs.az.gov/services_azgeomap.shtml. Accessed July 10, 2017. |
|----------------------|--|
| 3 4 5 6 | Lader, G., A. Raman, J. Davis, and K. Waters. 2016. Blowing Dust and Dust Storms: One of Arizona's Most Underrated Weather Hazards. NOAA Technical Memorandum NWS- WR 290. July 2016. National Oceanic and Atmospheric Administration (NOAA) National Weather Service and University of Arizona, Tucson, Arizona. |
| 7 8 | National Weather Service (NWS). 2018. Personal communication with National Weather Service Forecaster, Marvin Percha. October 25, 2018. |
| 9 10 | Natural Resources Conservation Service (NRCS). 2017. Web Soil Survey. Internet website: http://websoilsurvey.sc.egov.usda.gov/App/WebSoilSurvey.aspx. Accessed July 5, 2017. |
| 11 12 13 | United States Geological Survey (USGS). 2015. Earthquake Hazards Program, Quaternary Faults and Folds Database. Internet website: http://earthquake.usgs.gov/hazards/qfaults/. Accessed July 18, 2017. |
| 14 15 16 | United States Geological Survey (USGS). 2014. National Seismic Hazard Maps, Simplified Hazard Maps Internet website: https://earthquake.usgs.gov/hazards/hazmaps/conterminous/. Accessed July 28, 2017. |
| 17 18 19 | University Corporation for Atmospheric Research (UCAR). 2010. Forecasting Dust Storms v2. COMET Program. Internet website: https://www.meted.ucar.edu/mesoprim/dust/index.htm. |
| 20 | Section 3.13, Water Quality |
| 21 22 23 | Arizona Department of Environmental Quality (ADEQ). 2017a. Outstanding Arizona Waters (OAWs). May 31. Internet website: http://www.azdeq.gov/Stormwater. Accessed June 15, 2017. |
| 24 25 26 | Arizona Department of Environmental Quality (ADEQ). 2017b. Water Quality Division: Standards. Internet website: http://legacy.azdeq.gov/environ/water/standards/. Accessed September 23, 2017. |
| 27 28 29 | Arizona Department of Environmental Quality (ADEQ). 2017c. Water Quality Division: Permits: Municipal Separate Storm Sewer System (MS4). Internet website: http://epacy.azdeq.gov/environ/water/permits/ms4.html. Accessed November 12, 2107. |
| 30 31 32 33 | Arizona Department of Environmental Quality (ADEQ). 2016. Water Quality in Arizona 305(b) Assessment Report. Surface Water Monitoring and Assessments. June 20. Internet website: http://azdeq.gov/2016-water-quality-arizona-305b-assessment-report. Accessed July 5, 2017. |
| 34 35 36 | Arizona Department of Environmental Quality (ADEQ). 2013. Arizona Pollutant Discharge Elimination System Fact Sheet: Construction General Permit for Stormwater Discharges Associated with Construction Activity. June 3, 2013. |
| 37 38 39 | Arizona Department of Environmental Quality (ADEQ). 2007. Ambient Groundwater Quality of the Pinal Active Management Area: A 2005-2006 Baseline Study. Open File Report 08-01. Water Quality Division, Phoenix, Arizona. |

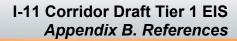


| 1 2 3 | Arizona Department of Environmental Quality (ADEQ). 2002. Groundwater Protection in Arizona: An Assessment of Groundwater Quality and the Effectiveness of Groundwater Programs A.R.S. §49-249. |
|----------------------|--|
| 4 5 6 7 | Arizona Department of Transportation (ADOT). 2017. Stormwater Management Plan. Environmental Planning, Water Resources Section. Internet website: https://www.azdot.gov/docs/default-source/planning/2015_ms4_permit_swmp_2-28-17.pdf?sfvrsn=2. Accessed March 27, 2018. |
| 8 9 | Arizona Department of Water Resources (ADWR). 2017a. Water Resources Data. Internet website: https://gisweb.azwater.gov/waterresourcedata/. Accessed July 12, 2017. |
| 10 11 12 13 | Arizona Department of Water Resources (ADWR). 2017b. Archived Planning Area Information for Outside AMAs. March 27. Internet website: http://www.azwater.gov/azdwr/StatewidePlanning/RuralPrograms/OutsideAMAs_PDFs_for_web/. Accessed June 29, 2017. |
| 14 15 16 17 | Arizona Department of Water Resources (ADWR). 2016. Active Management Areas (AMAs) & Irrigation Non-expansion Areas (INAs). December 5. Internet website: http://www.azwater.gov/AzDWR/WaterManagement/AMAs/default.htm. Accessed July 10, 2017. |
| 18 19 20 21 | Arizona Department of Water Resources (ADWR). 2008. Volume 8: Active Management Area Planning Area. In <i>Arizona Water Atlas</i> . Available at http://www.azwater.gov/azdwr/StatewidePlanning/WaterAtlas/ActiveManagementAreas/default.htm. |
| 22 23 | City of Tucson. 2017. Clearwater Renewable Resource Facility. Internet website: https://www.tucsonaz.gov/water/clearwater. Accessed November 17, 2017. |
| 24 25 26 | City of Tucson. 2005. Stormwater Ordinance No. 10209. Internet website: https://www.tucsonaz.gov/files/transportation/StormwaterOrd10209.pdf. Accessed November 12, 2017. |
| 27 28 29 | Cordy, G.E., D.J. Gellenbeck, J.B. Gebler, D.W. Anning, A.L. Coes, R.J. Edmonds, J.A. H. Rees, H.W. Sanger. 2000. <i>Water Quality in the Central Arizona Basins, Arizona, 1995-98</i> . Circular 1213, U.S. Geological Survey, Reston, Virginia. |
| 30 31 32 | Cowardin, L. M, V. Carter, F. C. Golet, and E. T LaRoe. 1979. <i>Classification of Wetlands and Deepwater Habitats of the United States</i> . US Department of the Interior, US Fish and Wildlife Service, Washington, D.C. |
| 33 34 35 | Federal Emergency Management Agency (FEMA). 2015. <i>National Flood Hazard Layer (NFHL)</i> . FEMA, Washington, D.C. Internet website: https://catalog.data.gov/dataset/national-flood-hazard-layer-nfhl#sec-dates. Accessed January 23, 2018. |
| 36 37 | Pima Association of Governments. 2002. Water Quality in Pima County. Tucson. Available at https://www.pagnet.org/documents/water/reports/WatQualPimaCty.pdf. |
| 38 39 40 | Pima County. 2017. Water. Internet website: http://webcms.pima.gov/government/environmental_quality/water/). Accessed September 23, 2017. |






| 1 2 3 4 | Pima County. 2013. Stormwater Management Program (SWMP). AZPDES Permit No. AZS000002. October 30. Internet website: https://webcms.pima.gov/UserFiles/Servers/Server_6/File/Government/Environmental% 20Quality/Water/Stormwater/2013_SWMP-Oct.pdf. Accessed August 12, 2017. |
|----------------------|--|
| 5 6 | United States Army Corps of Engineers (USACE). 2016. Engineer Regulation 1110-2-240, Water Control Management. Department of the Army, USACE, Washington, D.C. |
| 7 8 9 | United States Army Corps of Engineers (USACE). 1993. <i>Policy Guidance Letter 32, Use of Corps Reservoir Flowage Easement Lands</i> . Department of the Army, USACE, Washington, D.C. |
| 10 11 12 | United States Department of Transportation (USDOT). 1979. DOT Order 5650.2: Floodplain Management and Protection. April 23. Office of the Secretary, Department of Transportation, Washington, D.C. |
| 13 14 15 | United States Environmental Protection Agency (USEPA). 2016. Water: Ground Water: Sole Source Aquifer Program. February 23. Internet website: https://www3.epa.gov/region9/water/groundwater/ssa.html. Accessed June 17, 2017. |
| 16 17 18 19 | United States Environmental Protection Agency (USEPA). 2008. <i>Upper Santa Cruz & Avra Basin Sole Source Aquifer Designated Area</i> [map]. Sole Source Aquifers. Internet website: http://www.epa.gov/region9/water/groundwater/ssa-pdfs/Upper-Santa-Cruz-AvraBasin-SSA-map.pdf. Accessed June 24, 2017. |
| 20 21 | United States Fish and Wildlife Service (USFWS). 2017. <i>National Wetlands Inventory</i> . Internet website: https://www.fws.gov/wetlands/data/Mapper.html. Accessed August 24, 2017. |
| 22 | Section 3.14, Biological Resources |
| 23 24 25 | Arizona Game and Fish Department (AGFD). 2018a. Wildlife and Habitat Resources within the I-11 Study Area. Unpublished report prepared by the AGFD Habitat, Evaluation, and Lands Branch, Phoenix, Arizona. |
| 26 27 | Arizona Game and Fish Department (AGFD). 2018b. Digital Spatial Data, Large Intact Blocks. Provided by AGFD, August 2018. |
| 28 29 30 | Arizona Game and Fish Department (AGFD). 2017a. Digital map, Special Status Species. Provided by the AGFD Heritage Data Management System for planning purposes for the I-11 project. |
| 31 32 | Arizona Game and Fish Department (AGFD). 2017b. Yellow-billed Cuckoo records. Heritage Data Management System, Phoenix, Arizona. |
| 33 34 | Arizona Game and Fish Department (AGFD). 2016. Digital map, Arizona's Most-valued Hunting and Fishing Locations v1.0. Internet website: www.azgfd.com/recreation/valuemapping. |
| 35 36 37 | Arizona Game and Fish Department (AGFD). 2015. Chiricahua Leopard Frog (<i>Lithobates chiricahuensis</i>). Unpublished abstract compiled and edited by the Heritage Data Management System, Arizona Game and Fish Department, Phoenix, Arizona. |





| 1 2 | Arizona Game and Fish Department (AGFD). 2013a. The Pinal County Wildlife Connectivity Assessment: Report on Stakeholder Input. Phoenix, Arizona. |
|--------------------|---|
| 3 4 | Arizona Game and Fish Department (AGFD). 2013b. <i>The Yavapai County Wildlife Connectivity Assessment: Report on Stakeholder Input</i> . Phoenix, Arizona. |
| 5 6 7 | Arizona Game and Fish Department (AGFD). 2012a. <i>Arizona's State Wildlife Action Plan, 2012-2022</i> . Phoenix, Arizona. Available online at https://www.azgfd.com/wildlife/actionplan/. Accessed 07/11/2017. |
| 8 9 10 11 | Arizona Game and Fish Department (AGFD). 2012b. Northern Mexican gartersnake (<i>Thamnophis eques megalops</i>). Unpublished abstract compiled and edited by the Heritage Data Management System, Arizona Game and Fish Department, Phoenix, Arizona. |
| 12 13 14 | Arizona Game and Fish Department (AGFD). 2012c. Pima County Wildlife Connectivity Assessment: Detailed Linkages. Santa Rita – Sierrita Linkage Design. Report to the Regional Transportation Authority of Pima County. Phoenix, Arizona. |
| 15 16 17 | Arizona Game and Fish Department (AGFD). 2012d. <i>Pima County Wildlife Connectivity Assessment: Detailed Linkages. Coyote – Ironwood – Tucson Linkage Design</i> . Report to the Regional Transportation Authority of Pima County. |
| 18 19 | Arizona Game and Fish Department (AGFD). 2011. The Maricopa County Wildlife Connectivity Assessment: Report on Stakeholder Input. Phoenix, Arizona. |
| 20 21 22 | Arizona Game and Fish Department (AGFD). 2010. Ocelot (<i>Leopardus pardalis</i>). Unpublished abstract compiled and edited by the Heritage Data Management System, Arizona Game and Fish Department, Phoenix, Arizona. 8 pp. |
| 23 24 25 | Arizona Game and Fish Department (AGFD). 2006. Yuma Ridgeway's Rail (<i>Rallus obsoletus yumanensis</i>). Unpublished abstract compiled and edited by the Heritage Data Management System. Phoenix, Arizona. |
| 26 27 28 | Arizona Game and Fish Department (AGFD). 2005. Mexican Spotted Owl. (<i>Strix occidentalis lucida</i>). Unpublished abstract compiled and edited by the Heritage Data Management System. Phoenix, Arizona. |
| 29 30 31 | Arizona Game and Fish Department (AGFD). 2004. Jaguar (<i>Panthera onca</i>). Unpublished abstract compiled and edited by the Heritage Data Management System. Phoenix, Arizona. |
| 32 33 34 | Arizona Game and Fish Department (AGFD). 2003a. Huachuca water-umbel (<i>Lilaeopsis schaffneriana</i> [Schlecht] var. <i>recurva</i>). Unpublished abstract compiled and edited by the Heritage Data Management System. Phoenix, Arizona. |
| 35 36 37 | Arizona Game and Fish Department (AGFD). 2003b. Pima Pineapple Cactus (<i>Coryphantha scheeri</i> var. <i>robustispina</i>). Unpublished abstract compiled and edited by the Heritage Data Management System. Phoenix, Arizona. |
| | |





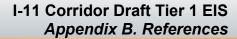
| 1 2 3 | Arizona Game and Fish Department (AGFD). 2002. Southwestern willow flycatcher (<i>Empidonax traillii extimus</i>). Unpublished abstract compiled and edited by the Heritage Data Management System. Phoenix, Arizona. |
|----------------------|---|
| 4 5 6 | Arizona Game and Fish Department (AGFD). 2001a. Gila Topminnow (<i>Poeciliopsis occidentalis</i> occidentalis). Unpublished abstract compiled and edited by the Heritage Data Management System. Phoenix, Arizona. |
| 7 8 9 | Arizona Game and Fish Department (AGFD). 2001b. Sonora Chub (<i>Gila ditaenia</i>). Unpublished abstract compiled and edited by the Heritage Data Management System. Phoenix, Arizona. |
| 10 11 | Arizona Important Bird Areas Program. 2011. About the Arizona IBA Program. Internet website: http://aziba.org/?page_id=32). Accessed 07/28/2017. |
| 12 13 | Arizona-Sonora Desert Museum. 2000. <i>A Natural History of the Sonoran Desert</i> . University of California Press, Oakland, California. |
| 14 15 16 17 | Arizona State Legislature. 2017. Arizona Revised Statute 3-205.01. Summary abatement of noxious weeds, crop pests or diseases under preapproved programs. Available at http://www.azleg.gov/viewdocument/?docName=http://www.azleg.gov/ars/3/00205-01.htm. Accessed 07/11/2017. |
| 18 19 20 | Arizona Wildlife Linkages Working Group (AWLWG). 2008a. Digital map: The Gila Bend Mountains - Sonoran Desert National Monument - Estrella Mountains Linkage. Available from the Corridor Design website at http://corridordesign.org/linkages/arizona. |
| 21 22 23 | Arizona Wildlife Linkages Working Group (AWLWG). 2008b. Digital map: The Patagonia - Santa Rita Mountains Linkage. Available from the Corridor Design website at http://corridordesign.org/linkages/arizona. |
| 24 25 | Arizona Wildlife Linkages Working Group (AWLWG). 2006a. <i>Arizona's Wildlife Linkages Assessment</i> . Arizona Department of Transportation, Phoenix, Arizona. |
| 26 27 28 | Arizona Wildlife Linkages Working Group (AWLWG). 2006b. Digital map: The Ironwood - Picacho Mountains Linkage. Available from the Corridor Design website at http://corridordesign.org/linkages/arizona. |
| 29 30 31 | Arizona Wildlife Linkages Working Group (AWLWG). 2006c. Digital map: The Santa Rita Mountains - Tumacacori Mountains Linkage. Available from the Corridor Design website at http://corridordesign.org/linkages/arizona. |
| 32 33 34 | Arizona Wildlife Linkages Working Group (AWLWG). 2006d. Digital map: The Tucson - Tortolita - Santa Catalina Linkage. Available from the Corridor Design website at http://corridordesign.org/linkages/arizona. |
| 35 36 37 | Arizona Wildlife Linkages Working Group (AWLWG). 2006e. Digital map, The Wickenburg - Hassayampa Linkage. Available from the Corridor Design website at http://corridordesign.org/linkages/arizona. |
| 38 39 | Audubon Arizona. 2017. Important Bird Areas. Internet website: http://az.audubon.org/important-bird-areas-10. Accessed 07/28/2017. |



| 1 2 3 4 5 6 7 | Avila-Villegas, S. and J.A. Lamberton-Moreno. 2013. Wildlife survey and monitoring in the Sky Island Region with an emphasis on neotropical felids. In <i>Merging Science and Management in a Rapidly Changing World: Biodiversity and Management of the Madrean Archipelago III</i> , compiled by Gottfried, Gerald J.; Folliott, Peter F.; Gebow, Brooke S.; and Eskew, Lane G. May 1-5, 2012.Tucson, Arizona. Proceedings RMRS-P-67. U.S. Department of Agriculture, Forest Service, Rocky Mountain Research Station, Fort Collins, Colorado. |
|---------------------------------|--|
| 8 9 10 | Beier, P., E. Garding, and D. Majka. 2008a. <i>Arizona Missing Linkages: Gila Bend – Sierra Estrella Linkage Design</i> . Report to Arizona Game and Fish Department. School of Forestry, Northern Arizona University, Flagstaff, Arizona. |
| 11 12 13 | Beier, P., E. Garding, and D. Majka. 2008b. <i>Arizona Missing Linkages: Patagonia – Santa Rita Linkage Design</i> . Report to Arizona Game and Fish Department. School of Forestry, Northern Arizona University, Flagstaff, Arizona. |
| 14 15 16 | Beier, P., E. Garding, and D. Majka. 2008c. <i>Arizona Missing Linkages: Tucson – Tortolita – Santa Catalina Mountains Linkage Design</i> . Report to Arizona Game and Fish Department. School of Forestry, Northern Arizona University, Flagstaff, Arizona. |
| 17 18 19 | Beier, P., D. Majka, and T. Bayless. 2006a. <i>Arizona Missing Linkages: Ironwood-Picacho Linkage Design</i> . Report to Arizona Game and Fish Department. School of Forestry, Northern Arizona University, Flagstaff, Arizona. |
| 20 21 22 | Beier, P., D. Majka, and T. Bayless. 2006b. <i>Arizona Missing Linkages: Santa Rita-Tumacacori Linkage Design</i> . Report to Arizona Game and Fish Department. School of Forestry, Northern Arizona University, Flagstaff, Arizona. |
| 23 24 25 | Beier, P., D. Majka, and T. Bayless. 2006c. <i>Arizona Missing Linkages: Wickenburg-Hassayampa Linkage Design</i> . Report to Arizona Game and Fish Department. School of Forestry, Northern Arizona University, Flagstaff, Arizona. |
| 26 27 28 | Beier, P., E. Garding, and D. Majka. 2006d. Arizona Missing Linkages: Tucson – Tortolita – Santa Catalina Mountains Linkage Design. Report to Arizona Game and Fish Department. School of Forestry, Northern Arizona University, Flagstaff, Arizona. |
| 29 30 | Brown, D. E. (Editor). 1994. Biotic Communities Southwestern United States and Northwestern Mexico. University of Utah Press, Salt Lake City, Utah. |
| 31 32 | Bureau of Land Management (BLM). 2009. Digital map: Southern Desert Tortoise Designated Habitat. Available at http://www.blm.gov/az/gis/files.htm. |
| 33 34 35 | Bureau of Reclamation (Reclamation). 2016a. I-11 Corridor Tier One (1) Environmental Impact Statement (EIS) Scoping Comments. United States Department of the Interior, Glendale Arizona, July 8, 2016. |
| 36 37 | Bureau of Reclamation (Reclamation). 2016b. Digital map: Bureau of Reclamation Tucson Area Properties. Provided by Reclamation for planning purposes for the I-11 project. |
| 38 | City of Tucson. 2018. City of Tucson Habitat Conservation Plan (undated draft). Downloaded |


39

from the City of Tucson website (© 2018) on 04/19/2018.





- 1 City of Tucson. 2014. Final Draft Avra Valley Habitat Conservation Plan. Tucson, Arizona.
- Culver, M. 2016. Jaguar surveying and monitoring in the United States (ver. 1.1, November 2016): U.S. Geological Survey Open-File Report 2016–1095.
- Emmons, I., and E. Nowak. 2016. Northern Mexican gartersnake (*Thamnophis eques megalops*) habitat use and ecology: monitoring surveys and radiotelemetry in the Verde Valley, Arizona. Final Report to Arizona Game and Fish Department Heritage Fund IIAPM Program, Grant # I12028. Colorado Plateau Research Station, Northern Arizona University, Flagstaff, Arizona.
- Halterman, M., M.J. Johnson, J.A. Holmes and S.A. Laymon. 2015. A Natural History Summary
 and Survey Protocol for the Western Distinct Population Segment of the Yellow-billed
 Cuckoo. US Fish and Wildlife Service, Colorado Plateau Research Station, Northern
 Arizona University, Flagstaff, Arizona.
- Haynes, L., J. Lamberton, C. Craddock, S. Prendergast, C. Prendergast, M. Colvin, B. Isaacs,
 E. Isaacs, R. Maxwell, S. Bless, D. Siegel, T. Dee, M. Culver, J. Koprowski. 2010.
 Mountain lions and bobcats of the Tucson Mountains: Monitoring population status and
 landscape connectivity. University of Arizona Wild Cat Research and Conservation.
 School of Natural Resources and Environment. University of Arizona. Tucson, Arizona.
- Luell, B., H. G. J. Bekker, R. Cuperus, J. Dufek, G. Fry, C. Hicks, V. Hlavac, V. Keller, C. Rosell,
 T. Sangwine, N. Torslov, and B. Wandall (eds.). 2003. Habitat Fragmentation due to
 Transportation Infrastructure: Wildlife and Traffic- A European Handbook for Identifying
 Conflicts and Designing Solutions. Cost 341, European Co-operation in the Field of
 Scientific and Technical Research. Available at http://www.iene.info/wp-content/uploads/COST341_Handbook.pdf
- Perkl, R. M., L. M. Norman, D. Mitchell, M. Feller, G. Smith, and N.R. Wilson. 2018. Urban
 growth and landscape connectivity threats assessment at Saguaro National Park,
 Arizona, USA. *Journal of Land Use Science*, DOI: 10.1080/1747423X.2018.1455905
- Perkl, R. M. 2013. *Arizona Landscape Integrity and Wildlife Connectivity Assessment*. University of Arizona and the Arizona Game and Fish Department. Tucson, Arizona.
- Pima County. 2017. Pima County Native Plant Ordinance, Chapter 18.72 Native Plant Preservation. Available at
- https://library.municode.com/az/pima_county/codes/code_of_ordinances?nodeId=TIT18 ZO_CH18.72NAPLPR. Accessed 07/11/2017.
- Pima County. 2016. *Pima County Multi-species Conservation Plan, Arizona: Final.* Submitted to the Arizona Ecological Services office of the U.S. Fish and Wildlife Service, Tucson, Arizona.
- Pima County. 2014. Digital map: Wildlife Corridors 2015. Available at http://gis.pima.gov/data/contents/mgpclis.cfm?sortby=fp.
- Pima County. 2013. Digital maps: Priority Conservation Area (PCA) Coverages. Available at http://gis.pima.gov/data/contents/mgpclis.cfm?sortby=fp.





| 1 2 | Pima County. 2001. <i>Pima County Comprehensive Plan Update</i> . Adopted by the Pima County Board of Supervisors on December 18, 2001. Tucson, Arizona. |
|----------------------|---|
| 3 4 5 | Pima County. 2000. <i>Draft preliminary Sonoran Desert Conservation Plan</i> . Report to the Pima County Board of Supervisors for the Sonoran Desert Conservation Plan. Tucson, Arizona. |
| 6 | Pima County. 1998. Native Plant Preservation Manual. Resolution No. 1998-112. P. 7 |
| 7 8 | Popowski, R. J. and P. R. Krausman. 2002. Use of crossings over the Tucson Aqueduct by selected mammals. <i>The Southwestern Naturalist</i> 47: 363-371. |
| 9 10 11 | The Nature Conservancy. 2004. Digital map: Biotic Communities of the Southwest, a digital version of Brown and Lowe's 1979 map "Biotic Communities of the Southwest." Available at http://azconservation.org. |
| 12 13 | Turner, M. G., R. H. Gardner, and R. V. O'Niell. 2001. Landscape Theory and Practice: Pattern and Process. Springer-Verlag, New York, Inc. |
| 14 15 | United States Fish and Wildlife Service (USFWS). 2017a. Digital map: Critical Habitat. Available at https://ecos.fws.gov/ecp/report/table/critical-habitat.html. |
| 16 17 18 | United States Fish and Wildlife Service (USFWS). 2017b. Recovery plan for Lilaeopsis schaffneriana ssp. recurva (Huachuca water umbel). Arizona Ecological Services Field Office, Tucson, Arizona. |
| 19 20 | United States Fish and Wildlife Service (USFWS). 2017c. Northern Mexican gartersnake: status of the species. Region 2, Arizona Ecological Services Office, Phoenix, Arizona. |
| 21 22 | United States Fish and Wildlife Service (USFWS). 2016. Jaguar Draft Recovery Plan (Panthera onca). Southwest Region, Albuquerque, New Mexico. |
| 23 24 25 | United States Fish and Wildlife Service (USFWS). 2015a. Revised Mexican Wolf 10(j) Rule and Revised Listing Frequently Asked Questions. USFWS Public Affairs Office, Southwest Region. Available at |
| 26 | https://www.fws.gov/southwest/es/mexicanwolf/pdf/Mexican_Wolf_f10j_FAQ_FINAL.pdf |
| 27 28 29 30 | United States Fish and Wildlife Service (USFWS). 2015b. Candidate Conservation Agreement for the Sonoran Desert Tortoise (<i>Gopherus Morafkai</i>) in Arizona, between the U.S. Fish and Wildlife Service and Cooperating Agencies comprising the Arizona Interagency Desert Tortoise Team. Available at |
| 31 32 | https://www.fws.gov/southwest/es/arizona/Documents/SpeciesDocs/SonoranTort/Final_SDT-CCA_201500527%20v2.%20all%20signatures.6.19.2015.pdf. |
| 33 34 35 | United States Fish and Wildlife Service (USFWS). 2015c. Conservation framework: Yuma clapper rail, Maricopa County, Arizona. Arizona Ecological Services Office, Phoenix, Arizona. |
| 36 37 38 | United States Fish and Wildlife Service (USFWS). 2015d. Status of species account for the Gila topminnow (<i>Poeciliopsis occidentalis</i>). Arizona Ecological Services Office, Phoenix, Arizona. |
| | |





| 1 2 | United | States Fish and Wildlife Service (USFWS). 2015e. Digital spatial data: USFWS Predicted Sonoran Desert Tortoise Habitat – U.S. Provided by USFWS August 2018. |
|----------------------|--------|--|
| 3 4 5 | United | States Fish and Wildlife Service (USFWS). 2014a. Southwestern willow flycatcher (<i>Empidonax traillii extimus</i>) 5-Year review: summary and evaluation. Arizona Ecological Services Office, Phoenix, Arizona. |
| 6 7 | United | States Fish and Wildlife Service (USFWS). 2014b. Endangered and Threatened Wildlife and Plants; Designation of Critical Habitat for Jaguar. 79 FR 12572. |
| 8 9 10 | United | States Fish and Wildlife Service (USFWS). 2014c. Huachuca water umbel (<i>Lilaeopsis schaffneriana</i> ssp. <i>recurva</i>) 5-year review: summary and evaluation. Arizona Ecological Services Tucson Sub-Office Tucson, Arizona. |
| 11 12 13 14 | United | States Fish and Wildlife Service (USFWS). 2014d. Northern Mexican gartersnake (<i>Thamnophis eques megalops</i>) general species description. Available at https://www.fws.gov/southwest/es/arizona/Documents/Redbook/Northern%20Mexican% 20gartersnake%20RB.pdf. |
| 15 16 17 | United | States Fish and Wildlife Service (USFWS). 2013a. Mexican spotted owl (<i>Strix occidentalis lucida</i>) 5-Year review short form summary. Arizona Ecological Services Office, Phoenix, Arizona. |
| 18 19 20 | United | States Fish and Wildlife Service (USFWS). 2013b. Sonora chub/Charalito Sonorense (<i>Gila ditaenia</i>) 5-Year review: summary and evaluation. Arizona Ecological Services Office, Phoenix, Arizona. |
| 21 22 | United | States Fish and Wildlife Service (USFWS). 2012. Final recovery plan for the Mexican spotted owl (<i>Strix occidentalis lucida</i>), first revision. Albuquerque, New Mexico. |
| 23 24 25 | United | States Fish and Wildlife Service (USFWS). 2011. Endangered and Threatened Wildlife and Plants; Establishment of a Nonessential Experimental Population of Sonoran Pronghorn in Southwestern Arizona. Federal Register, vol. 76, no. 87. 25593-25611. |
| 26 27 28 | United | States Fish and Wildlife Service (USFWS). 2010. Yuma clapper rail recovery plan (<i>Rallus longirostris yumanensis</i>): draft first revision. Southwest Region, Albuquerque, New Mexico. |
| 29 30 31 32 | United | States Fish and Wildlife Service (USFWS). 2008. General species information for the Gila topminnow. Available at https://www.fws.gov/southwest/es/arizona/Documents/Redbook/Gila%20Topminnow%2 0RB.pdf. |
| 33 34 35 36 | United | States Geological Survey (USGS). 2004. National Gap Analysis Program, Provisional Digital Land Cover Map for the Southwestern United States. Version 1.0. RS/GIS Laboratory, College of Natural Resources, Utah State University. Available at http://www.swregap.org. |
| 37 38 | van La | ngevelde F., C. van Dooremalen, and C. F. Jaarsma. 2009. Traffic mortality and the role of minor roads. <i>Journal of Environmental Management</i> , 90:660-667. |
| | | |



| 1 S | ection | 3.17 | ', Indirec | t and | Cumul | lative | Effects |
|-----|--------|------|------------|-------|-------|--------|---------|
|-----|--------|------|------------|-------|-------|--------|---------|

- Arizona Department of Transportation (ADOT). 2017. Arizona Statewide Travel Demand Model (Arizona Model). 2040 model runs completed in August 2017.
 Arizona Department of Transportation (ADOT). 2011. What Moves you Arizona: Long-Range Transportation Plan 2010 2035.
 Arizona Geographic Alliance. 2014. Arizona's Indian Reservations. Internet website: https://geoalliance.asu.edu/sites/default/files/maps/AZ ReservationsBW.pdf. Accessed
- November 9, 2017.
 Council on Environmental Quality (CEQ). 1997. Considering Cumulative Effects under the
 National Environmental Policy Act. Available at
- 11 https://www.energy.gov/sites/prod/files/nepapub/nepa_documents/RedDont/G-CEQ-ConsidCumulEffects.pdf.
- Encyclopedia Britannica. 2017. Ironwood Forest National Monument. Internet website:

 https://www.britannica.com/place/Ironwood-Forest-National-Monument. Accessed

 September 18, 2017.
- Federal Highway Administration (FHWA). 1992. Secondary and Cumulative Impact Assessment
 in the Highway Project Development Process. Project Development Branch, HEP-32.
 April.
- Sonoran Solar Energy, LLC. 2011. Sonoran Solar Energy Project. Internet website: http://www.sonoransolarenergyproject.com/. Accessed November 8, 2017.
- The American Southwest. 2017. Sonoran Desert National Monument. Internet website:

 http://www.americansouthwest.net/arizona/sonoran_desert/national_monument.html.

 Accessed September 18, 2017.
- Transportation Research Board (TRB). 2002. Desk Reference for Estimating the Indirect Effects
 of Proposed Transportation Projects. National Cooperative Highway Research Program,
 Report 466. National Academy Press, Washington, D.C.
- Union Pacific Railroad (UPRR). 2017. *Union Pacific in Arizona*. Internet website:

 https://www.up.com/cs/groups/public/@uprr/@corprel/documents/up_pdf_nativedocs/pdf
 arizona_usguide.pdf. Accessed November 9, 2017.
- United States Department of Agriculture (USDA). 2014. 2012 Census of Agriculture. Available at https://www.agcensus.usda.gov/Publications/2012/. Accessed November 9, 2017.
- United States Department of Agriculture (USDA). 2012. Census of Agriculture Volume 1,
 Chapter 2: County Level Data. Available at
 https://www.agcensus.usda.gov/Publications/2012/Full_Report/Volume_1,_Chapter_2_C
 ounty_Level/Arizona/. Accessed September 12, 2017.
- United States Environmental Protection Agency (USEPA). 1999. Consideration of Cumulative
 Impacts in EPA Review of NEPA documents.



Chapter 4, Section 4(f) Evaluation

| 2 | AECOM. 2017. I-11 Tier 1 Environmental Impact Statement, Cost Estimate Report. |
|----------------|---|
| 3 4 5 | American Association of State Highway and Transportation Officials, 2009. Complying with Section 4(f) of the US DOT Act, AASHTO Practitioner's Handbook No. 11. Center for Environmental Excellence at AASHTO. |
| 6 7 | Arizona Department of Transportation (ADOT). 2017. <i>I-11 Tier 1 EIS Purpose and Need Memorandum</i> . |
| 8 9 | Arizona Game and Fish Department (AGFD). 2018. Wildlife Habitat Resources within the I-11 Study Area. |
| 10 11 | Arizona Game and Fish Department (AGFD). 2012. Lower Gila River Wildlife Area Property Operational Plan. |
| 12 | City of Tucson. 2014. Avra Valley Habitat Conservation Plan. |
| 13 | City of Tucson. 2014. Environmental Assessment of the Avra Valley Habitat Conservation Plan. |
| 14 | City of Tucson. 2012. El Paso and Southwestern Greenway Master Plan. |
| 15 16 17 | Federal Highway Administration (FHWA). 2012. Section 4(f) Policy Paper. Office of Planning, Environment and Realty, Project Development and Environmental Review, Washington DC. |
| 18 19 20 | Federal Highway Administration (FHWA) and Arizona Department of Transportation. 2010. <i>I-10 Corridor Study: Junction I-8 to Tangerine Road Draft Environmental Impact Statement and Section 4(f) Evaluation, Volume I, Main Text.</i> |
| 21 22 | Maricopa Association of Governments. 2016. <i>Transportation Improvement Program, Fiscal Years 2017-2021</i> . |
| 23 24 | Maricopa County Parks and Recreation. 2012. Vulture Mountain Cooperative Recreation Management Area Master Plan. |
| 25 26 | Maricopa County Parks and Recreation. 2009. Parks and Recreation Strategic System Master Plan. |
| 27 28 | Maricopa County Parks and Recreation Commission. 1969. <i>Master Plan, Buckeye Hills Recreation Area</i> . |
| 29 | Maricopa County Trail Commission. 2004. Maricopa County Regional Trail System Plan. |
| 30 31 | Nevada Department of Transportation and Arizona Department of Transportation (NDOT and ADOT). 2014. <i>I-11 and Intermountain West Corridor, Corridor Concept Report</i> . |
| 32 | Pima County. 2007. The Canoa Ranch Master Plan. |



| 1 2 3 | Pima County. 2000. Resolution No. 2000-63: A Resolution of the Board of Supervisors of Pima County, Arizona, to Pursue the Establishment of a Ragged Top and Silverbell Mountains Ironwood Preserve Consistent with the Sonoran Desert Conservation Plan. |
|--|---|
| 4 5 6 | Pima County Cultural Resources Office, Pima County Natural Resources, Parks and Recreation Department; and US Department of the Interior. 2002. <i>Master Plan for Pima County, Arizona Segment, Juan Bautista de Anza National Historic Trail</i> . |
| 7 | Pinal County. 2016. Map of Palo Verde Regional Park Preferred Alternative. |
| 8 | Pinal County. 2016. Updated Map to Open Space and Trails Master Plan. |
| 9 | Pinal County. 2007. Pinal County Open Space and Trails Master Plan. |
| 10 11 | Sun Corridor Metropolitan Planning Organization. 2016. FY 2016-2025 Transportation Improvement Program. |
| 12 13 | United States Bureau of Land Management (BLM). 2014. <i>Ironwood Forest National Monument, Manager's Annual Report FY 2014.</i> |
| 14 15 | United States Bureau of Land Management (BLM). 2014. Sonoran Desert National Monument, Manager's Annual Report FY 2014. |
| 16 17 18 | United States Bureau of Land Management (BLM). 2012. Lower Sonoran Record of Decision/Approved Resource Management Plan, Map 18, Special Designations, Gila River Parcels. |
| 19 20 21 | United States Department of Agriculture (USDA). 2013. Draft Programmatic Environmental Impact Statement for Revision of the Coronado National Forest Land and Resource Management Plan. |
| 22 | United States Department of Agriculture. 2005 (update). Coronado National Forest Plan. |
| 23 24 | United States Fish and Wildlife Service (USFWS). 1992. <i>Gila River Waterfowl Area Project</i> (map). |
| 25 26 | United States Fish and Wildlife Service (USFWS) and Arizona Game and Fish Department (AGFD). 1954. Cooperative Agreement (for PLO 1015 lands). |
| 27 28 | United States Fish and Wildlife Service (USFWS) and City of Tucson. 2014. Environmental Assessment of the Avra Valley Habitat Conservation Plan. |
| 29 | GIS Resources |
| 30 31 32 33 34 35 36 | Available electronic data files provided in 2016 and 2017 by: • State of Arizona • Santa Cruz County • Pima County • Pinal County • Maricopa County • Yavapai County |



1 Websites

- 2 The following websites were accessed by AECOM in June and July 2017:
- 3 Arizona Game and Fish Commission, https://www.azgfd.com/
- 4 Arizona State Parks, https://azstateparks.com/
- 5 Bureau of Land Management, https://www.blm.gov/
- 6 Bureau of Reclamation, https://www.usbr.gov/
- 7 City of Buckeye Parks and Recreation, www.buckeyeaz.gov/parks-recreation/
- 8 City of Nogales Parks and Recreation, www.nogalesaz.gov/parks-and-rec/
- 9 City of Tucson Parks and Recreation, https://www.tucsonaz.gov/parks
- 10 Department of Agriculture, https://agriculture.az.gov/
- 11 Federal Highway Administration (Section 4(f) page),
- 12 https://www.environment.fhwa.dot.gov/4f/index.asp
- 13 Fish and Wildlife Service, https://www.fws.gov/
- 14 Forest Service, https://www.fs.fed.us/
- 15 Maricopa County Parks and Recreation https://www.maricopacountyparks.net/
- 16 National Park Service, https://www.nps.gov/
- 17 Pima County Natural Resources, Parks and Recreation, http://webcms.pima.gov/recreation/
- 18 Pinal County Open Space and Trails,
- 19 http://www.pinalcountyaz.gov/OpenSpaceTrails/Pages/Home.aspx
- 20 Santa Cruz County Parks Department, www.scparks.com/
- 21 The Nature Conservancy,
- 22 https://www.nature.org/ourinitiatives/regions/northamerica/.../arizona/index.htm,
- 23 accessed by AECOM in June and July 2017.
- 24 Town of Goodyear Parks and Recreation, www.goodyearaz.gov/government/parks-recreation
- Town of Marana Parks and Recreation, www.maranaaz.gov/recreation/
- 26 Town of Sahuarita Parks and Recreation, http://sahuaritaaz.gov/index.aspx?NID=197
- 27 Town of Wickenburg Parks and Recreation, www.ci.wickenburg.az.us/65/Parks-Recreation-
- 28 Facilities
- 29 University of Arizona, http://tumamoc.arizona.edu/
- 30 Yavapai County Parks Department, www.yavapai.us/facilities/yavapai-county-parks



1

Chapter 5, Coordination and Outreach

| 2 3 4 | Arizona Department of Transportation (ADOT). 2017a. Scoping Summary Report – Final. January 2017. Available at http://i11study.com/Arizona/Meetings.asp. Accessed February 22, 2018. |
|--------------|---|
| 5 6 7 | Arizona Department of Transportation (ADOT). 2017b. Agency and Public Information Meeting Summary Report. November 2017. Available at http://i11study.com/Arizona/Meetings.asp. Accessed February 23, 2018. |
| 8 9 10 | Arizona Department of Transportation (ADOT). 2017c. <i>Alternatives Selection Report</i> . December 2017. Available at http://i11study.com/Arizona/Documents.asp. Accessed February 23, 2018. |
| 11 12 | United States Department of Justice. 2015. <i>Executive Order 13166</i> . Available at https://www.justice.gov/crt/executive-order-13166. Accessed February 21, 2018. |